

Major Road:CHATTERTON WAYMinor Road:ROYAL OAK AVEMunicipality:District of Saanich

File Name: Chatterton Way and Royal Oak Ave - October 2023.xlsx

**Location #:** TIN000987 **Count ID:** 2023055

**Date:** October 19, 2023

Day-of-week: Thursday

Intersection Type: 4-leg Signalized: No

Weather: Rain in morning, partly cloudy, 15°

Vehicle Classification: Car, Trucks, Pedestrian, Bikes

Time of Day	Start	End	Duration
AM	07:30	09:30	02:00
MD	ı	-	ı
PM	14:00	18:00	04:00
Total	07:30	18:00	06:00

#### **Notes**

#### Comments

Thu Oct 19, 2023

Full Length (7:30 AM-9:30 AM, 2 PM-6 PM)

All Classes (Motorcycles, Lights, Single-Unit Trucks, Articulated Trucks, Buses, Pedestrians, Bicycles on Road, Bicycles on

Crosswalk)

All Movements

ID: 1123727, Location: 48.494416, -123.38407, Site Code: TIN000987



### **McElhanney**

Provided by: McElhanney Kamloops 710 Laval Crescent, Kamloops, BC, V2C5P3, CA

1111000907						1																		
Leg	Royal (		e			1 "	Oak Ave	e				Chatter		y				Chattert		y				
Direction	Eastbou				- 1	Westbo					- 1.	Northbo					_	Southbo					- 1.	<u> </u>
Time	L	T			p Ped*	+	T				Ped*	L	T				ed*	L	T	R	U	App	Ped*	$\longrightarrow$
2023-10-19 7:30AM	2	1	1	0	4 1		0	0	0	8	1	0	9	0	0	9	0	0	13	0	0	13	1	34
7:45AM	0	0	1	0	1 (	-	2	3	0	13	0	0	14		0	18	0	1	19	0	0	20	1	52
Hourly Total	2	1	2	0	5 1	. 16	2	3	0	21	1	0	23	4	0	27	0	1	32	0	0	33	2	86
8:00AM	0	0	3	0	3 1	. 8	0	1	0	9	0		19		0	23	0	1	20	0	0	21	1	56
8:15AM	1	0	2	0	3 1	. 9	2	0	0	11	0	1	33		0	39	0	2	20	0	0	22	1	75
8:30AM	1	1	2	0	4 (	_	2	0	0	12	0	_	32		0	35	1	0	30	0	0	30	6	81
8:45AM	0	1	0	0	1 (		1	1	0	16	0	0	26	5	0	31	0	3	27	1	0	31	1	79
Hourly Total	2	2			11 2	_	5	2		48	0		110			28	1	6	97	1	0	104	9	291
9:00AM	1	0		0	2 (	_	0	2	0	14	0	1	24		0	36	0	0	27	1	0	28	3	80
9:15AM	0	0	1	0	1 1	. 10	0	0	0	10	0		22		0	25	0	1	25	0	0	26	2	62
Hourly Total	1	0	2	0	3 1	. 22	0	2	0	24	0	1	46	14	0	61	0	1	52	1	0	54	5	142
2:00PM	0	0	0	0	0 2		1	0	0	8	1	0	43	14	0	57	0	0	31	1	0	32	2	97
2:15PM	1	1	0	0	2 5		2	4	0	12	1	2	44		0	56	0	1	45	1	0	47	1	117
2:30PM	1	1	0	0	<b>2</b> 1		0	1	0	6	1	3	40	6	0	49	0	1	35	0	0	36	0	93
2:45PM	1	1	2	0	4 2	_	1	2	0	14	0		46	11	0	58	0	3	34	2	0	39	3	115
Hourly Total	3	3	2	0	<b>8</b> 10	29	4	7	0	40	3	6	173	41	0 2	220	0	5	145	4	0	154	6	422
3:00PM	2	2	0	0	4 (	10	1	2	0	13	0	1	46	8	0	55	0	4	62	0	0	66	1	138
3:15PM	2	3	0	0	5 7		0	3	0	15	2	1	34	6	0	41	0	3	59	3	0	65	6	126
3:30PM	1	1	1	0	3 4		0	1	0	8	2	2	47	1	0	50	1	1	31	0	0	32	7	93
3:45PM	1	2	0	0	3 3	7	1	2	0	10	0	5	35	8	0	48	0	2	30	2	0	34	2	95
Hourly Total	6	8	1	0 :	15 20	36	2	8	0	46	4	9	162	23	0 1	94	1	10	182	5	0	197	16	452
4:00PM	1	1	0	0	2 5	4	0	1	0	5	0	1	32	14	0	47	0	1	39	1	0	41	4	95
4:15PM	1	1	1	0	<b>3</b> 1	. 5	1	0	0	6	0	0	38	13	0	51	1	2	40	2	1	45	0	105
4:30PM	0	0	1	0	1 2	12	0	3	0	15	1	3	39	16	0	58	0	1	49	2	1	53	1	127
4:45PM	0	2	1	0	<b>3</b> 1	. 8	0	3	0	11	0	0	35	8	0	43	1	5	47	0	0	52	1	109
Hourly Total	2	4	3	0	9 9	29	1	7	0	37	1	4	144	51	0 1	99	2	9	175	5	2	191	6	436
5:00PM	1	3	1	0	5 2	2 7	1	2	0	10	0	3	33	9	0	45	1	1	45	0	0	46	1	106
5:15PM	0	3	0	0	3 5	3	1	1	0	5	1	0	27	9	0	36	1	3	31	1	0	35	0	79
5:30PM	0	1	3	0	4	3	1	1	0	5	1	1	28	7	0	36	1	1	25	2	0	28	0	73
5:45PM	0	1	0	0	1 2	6	1	3	0	10	3	1	36	9	0	46	1	3	27	1	0	31	1	88
Hourly Total	1	8	4	0	l <b>3</b> 9	19	4	7	0	30	5	5	124	34	0 1	63	4	8	128	4	0	140	2	346
Total	17	26	21	0 (	<b>54</b> 52	192	18	36	0	246	14	27	782	183	0 9	992	8	40	811	20	2	873	46	2175
% Approach	26.6%	40.6%	32.8% 0	1%	_	- 78.0%	7.3%	14.6% (	)%	-	-	2.7%	78.8%	18.4% 0	%	-	-	4.6%	92.9%	2.3%	0.2%	-		<u> </u>
% Total	0.8%	1.2%	1.0% 0	% 2.9	%	8.8%	0.8%	1.7% (	% 11	1.3%	-	1.2%	36.0%	8.4% 0	% <b>45</b> .	6%	-	1.8% 3	37.3%	0.9%	0.1%	10.1%		<u> </u>
Motorcycles	0	0	1	0	1 .	- 2	0	0	0	2	-	1	4	0	0	5	-	0	3	0	0	3	_	11
% Motorcycles	0%	0%	4.8% 0	% 1.6	%	1.0%	0%	0% (	% (	).8%	-	3.7%	0.5%	0% 0	% <b>0</b> .	5%	-	0%	0.4%	0%	0%	0.3%		0.5%
Lights	14	11	17	0 4	12	184	6	34	0	224	-	21	754	173	0 9	948	-	39	782	19	2	842		2056
% Lights	82.4%	42.3%	81.0% 0	% 65.6	%	95.8%	33.3% 9	94.4% (	% 91	1.1%	-	77.8%	96.4%	94.5% 0	% <b>95</b> .	6%	-	97.5% 9	6.4%	95.0%	100% 9	6.4%	_	94.5%
Single-Unit Trucks	0	0	0	0	0	- 3	0	2	0	5	-	0	9	4	0	13	-	0	10	0	0	10		28
% Single-Unit Trucks	0%	0%	0% 0	% 0	%	1.6%	0%	5.6% (	)% 2	2.0%	-	0%	1.2%	2.2% 0	% 1.	3%	-	0%	1.2%	0%	0%	1.1%		1.3%
Articulated Trucks	0	0	0	0	0	- 1	0	0	0	1	-	0	0	1	0	1	-	0	0	0	0	0	_	2
% Articulated Trucks	0%	0%	0% 0	% 0	%	0.5%	0%	0% (	% (	).4%	-	0%	0%	0.5% 0	% <b>0</b> .	1%	-	0%	0%	0%	0%	0%	_	0.1%
Buses	_	0	2		3	- 0	0	0		0	-	3	13	0		16	-	1	9	0	0	10	-	29
% Buses	_	0%	9.5% 0			- 0%	0%	0% (		0%	-	11.1%	1.7%		% 1.		-	2.5%	1.1%	0%	0%	1.1%	_	1.3%
Bicycles on Road	_	15	1		18	- 2	12	0		14	-	2	2	5		9	-	0	7	1	0	8		49
% Bicycles on Road	_	57.7%	4.8% 0			+	66.7%	0% (	)% 5		-	7.4%	0.3%	2.7% 0			-	0%	0.9%	5.0%	0%	0.9%	-	2.3%
Pedestrians	-	-	_		- 52		_		-	-	13	-	-	-		-	7	_	-	_	_	_	44	
% Pedestrians	-	_	_		- 100%	+	_		-		92.9%	-	_	_		- 87.	5%	_	_	_	_	_ <u>C</u>	95.7%	_
Bicycles on Crosswalk	-	-	_	-	- (	_	_	_	-	-	1	-	_	-	-	-	1	_	-	_	_	-	2	$\Box$
% Bicycles on Crosswalk	_	-		-	- 0%		-		_	-	7.1%	-	-	-		- 12.	5%	-	_	-	-	-	4.3%	_
	1				- / (	1																		

 $<sup>^*</sup>$ Pedestrians and Bicycles on Crosswalk. L: Left, R: Right, T: Thru, U: U-Turn

Thu Oct 19, 2023

Full Length (7:30 AM-9:30 AM, 2 PM-6 PM) All Classes (Motorcycles, Lights, Single-Unit Trucks, Articulated Trucks, Buses, Pedestrians, Bicycles on Road, Bicycles on Crosswalk) All Movements

ID: 1123727, Location: 48.494416, -123.38407, Site

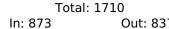
Code: TIN000987

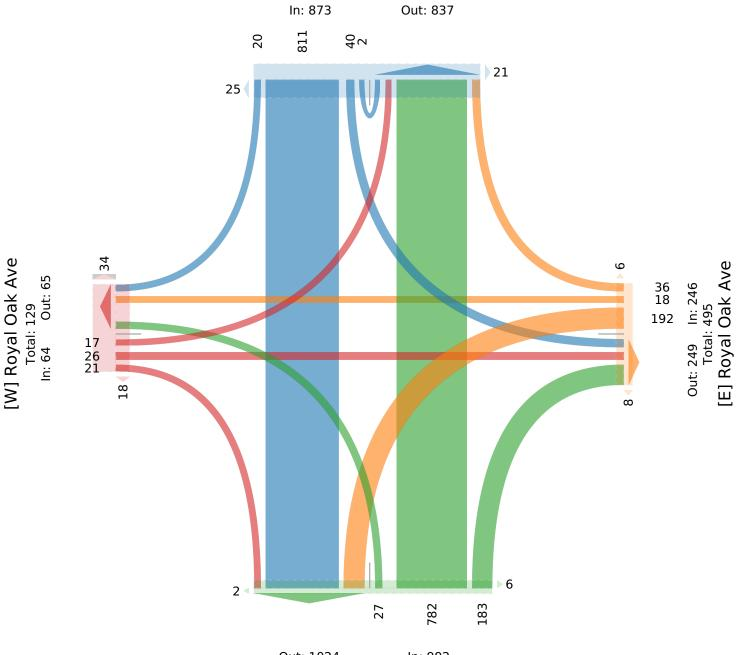


# McElhanney

Provided by: McElhanney Kamloops 710 Laval Crescent, Kamloops, BC, V2C5P3, CA

### [N] Chatterton Way





Out: 1024 In: 992 Total: 2016

[S] Chatterton Way

Thu Oct 19, 2023

AM Peak (8:15 AM - 9:15 AM)

All Classes (Motorcycles, Lights, Single-Unit Trucks, Articulated Trucks, Buses, Pedestrians, Bicycles on Road,

Bicycles on Crosswalk)

All Movements

ID: 1123727, Location: 48.494416, -123.38407, Site Code:

TIN000987



### **McElhanney**

Provided by: McElhanney Kamloops 710 Laval Crescent, Kamloops, BC, V2C5P3, CA

Leg	Royal (	Oak Av	e				Royal C	ak Av	e				Chatte	ton Wa	ıy				Chatter	ton Wa	y				
Direction	Eastbou	ınd					Westbo	und					Northb	ound					Southb	ound					ı
Time	L	T	R	U	App	Ped*	L	T	R	U	App 1	Ped*	L	T	R	U	App	Ped*	L	T	R	U	App	Ped*	Int
2023-10-19 8:15AM	1	0	2	0	3	1	9	2	0	0	11	0	1	33	5	0	39	0	2	20	0	0	22	1	75
8:30AM	1	1	2	0	4	0	10	2	0	0	12	0	0	32	3	0	35	1	0	30	0	0	30	6	81
8:45AM	0	1	0	0	1	0	14	1	1	0	16	0	0	26	5	0	31	0	3	27	1	0	31	1	79
9:00AM	1	0	1	0	2	0	12	0	2	0	14	0	1	24	11	0	36	0	0	27	1	0	28	3	80
Total	3	2	5	0	10	1	45	5	3	0	53	0	2	115	24	0	141	1	5	104	2	0	111	11	315
% Approach	30.0%	20.0%	50.0%	0%	-	-	84.9%	9.4%	5.7% (	)%	-	-	1.4%	81.6%	17.0% (	)%	-	-	4.5%	93.7%	1.8%	0%	-	-	
% Total	1.0%	0.6%	1.6%	0%	3.2%	-	14.3%	1.6%	1.0% (	)% 1	6.8%	-	0.6%	36.5%	7.6% (	)% 4	14.8%	-	1.6%	33.0%	0.6%	0% <b>3</b>	5.2%	-	
PHF	0.250	0.500	0.625	-	0.667	-	0.768	0.250	0.375	-	0.734	-	0.250	0.871	0.523	-	0.914	-	0.417	0.858	0.500	- (	0.887	-	0.974
Motorcycles	0	0	1	0	1	-	0	0	0	0	0	-	0	0	0	0	0	-	0	0	0	0	0	-	1
% Motorcycles	0%	0%	20.0%	0% 1	10.0%	-	0%	0%	0% (	)%	0%	-	0%	0%	0% (	)%	0%	-	0%	0%	0%	0%	0%	-	0.3%
Lights	1	2	4	0	7	-	43	1	3	0	47	-	1	107	22	0	130	-	4	98	2	0	104	-	288
% Lights	33.3%	100%	80.0%	0% 2	70.0%	-	95.6%	20.0%	100% (	)% <b>E</b>	38.7%	-	50.0%	93.0%	91.7% (	)% 9	92.2%	-	80.0%	94.2%	100%	0% <b>9</b>	3.7%	-	91.4%
Single-Unit Trucks	0	0	0	0	0	-	0	0	0	0	0	-	0	4	0	0	4	-	0	4	0	0	4	-	8
% Single-Unit Trucks	0%	0%	0%	0%	0%	-	0%	0%	0% (	)%	0%	-	0%	3.5%	0% (	)%	2.8%	-	0%	3.8%	0%	0%	3.6%	-	2.5%
Articulated Trucks	0	0	0	0	0	-	0	0	0	0	0	-	0	0	1	0	1	-	0	0	0	0	0	-	1
% Articulated Trucks	0%	0%	0%	0%	0%	-	0%	0%	0% (	)%	0%	-	0%	0%	4.2% (	)%	0.7%	-	0%	0%	0%	0%	0%	-	0.3%
Buses	0	0	0	0	0	-	0	0	0	0	0	-	0	4	0	0	4	-	1	1	0	0	2	-	6
% Buses	0%	0%	0%	0%	0%	-	0%	0%	0% (	)%	0%	-	0%	3.5%	0% (	)%	2.8%	-	20.0%	1.0%	0%	0%	1.8%	-	1.9%
Bicycles on Road	2	0	0	0	2	-	2	4	0	0	6	-	1	0	1	0	2	-	0	1	0	0	1	-	11
% Bicycles on Road	66.7%	0%	0%	0% 2	20.0%	-	4.4% 8	30.0%	0% (	)% 1	1.3%	-	50.0%	0%	4.2% (	)%	1.4%	-	0%	1.0%	0%	0%	0.9%	-	3.5%
Pedestrians	-	-	-	-	-	1	-	-	-	-	-	0	-	-	-	-	-	1	-	-	-	-	-	11	
% Pedestrians	-	-	-	-	- 1	.00%	-	-	-	-	-	-	-	-	-	-	-	100%	-	-	-	-	- 1	100%	
Bicycles on Crosswalk	-	-	-	-	_	0	-	-	-	-	-	0	-	-	-	-		0	-	-	-	-	-	0	
% Bicycles on Crosswalk	-	-	-	-	-	0%	-	-	-	-	-	-	-	-	-	-	-	0%	-	-	-	-	-	0%	

<sup>\*</sup>Pedestrians and Bicycles on Crosswalk. L: Left, R: Right, T: Thru, U: U-Turn

Thu Oct 19, 2023 AM Peak (8:15 AM - 9:15 AM) All Classes (Motorcycles, Lights, Single-Unit Trucks, Articulated Trucks, Buses, Pedestrians, Bicycles on Road, Bicycles on Crosswalk) All Movements

ID: 1123727, Location: 48.494416, -123.38407, Site

Code: TIN000987

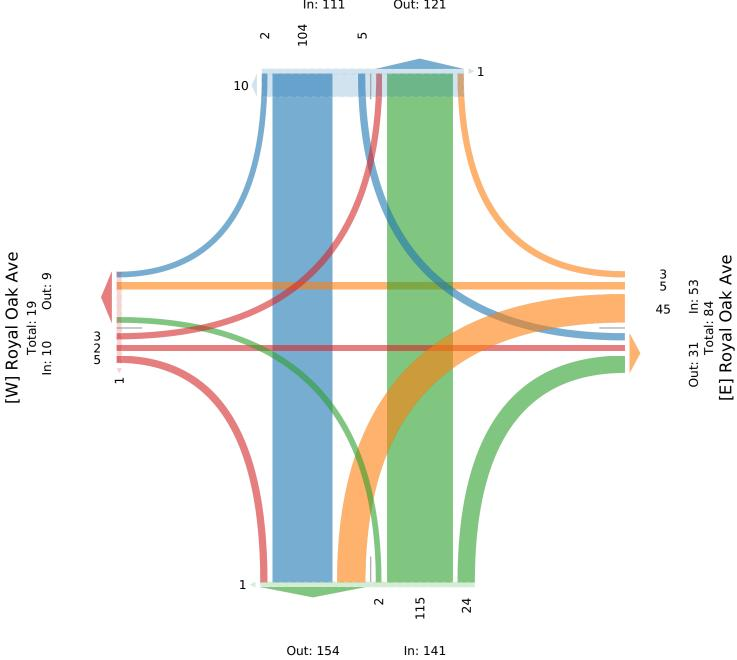


# McElhanney

Provided by: McElhanney Kamloops 710 Laval Crescent, Kamloops, BC, V2C5P3, CA



Total: 232 In: 111 Out: 121



Total: 295

[S] Chatterton Way

Thu Oct 19, 2023

PM Peak (2:30 PM - 3:30 PM) - Overall Peak Hour All Classes (Motorcycles, Lights, Single-Unit Trucks, Articulated Trucks, Buses, Pedestrians, Bicycles on Road, Bicycles on Crosswalk)

All Movements

ID: 1123727, Location: 48.494416, -123.38407, Site Code:

TIN000987



## **McElhanney**

Provided by: McElhanney Kamloops 710 Laval Crescent, Kamloops, BC, V2C5P3, CA

Leg	Royal (	Oak Av	e				Royal (	Oak Av	re				Chatter	ton Wa	ny				Chatte	rton Wa	ау				
Direction	Eastbo	und					Westbo	und					Northb	ound					Southb	ound					
Time	L	T	R	U	App	Ped*	L	T	R	U	App	Ped*	L	T	R	U	App P	ed*	L	T	R	U	App	Ped*	Int
2023-10-19 2:30PM	1	1	0	0	2	1	5	0	1	0	6	1	3	40	6	0	49	0	1	35	0	0	36	0	93
2:45PM	1	1	2	0	4	2	11	1	2	0	14	0	1	46	11	0	58	0	3	34	2	0	39	3	115
3:00PM	2	2	0	0	4	6	10	1	2	0	13	0	1	46	8	0	55	0	4	62	0	0	66	1	138
3:15PM	2	3	0	0	5	7	12	0	3	0	15	2	1	34	6	0	41	0	3	59	3	0	65	6	126
Total	6	7	2	0	15	16	38	2	8	0	48	3	6	166	31	0	203	0	11	190	5	0	206	10	472
% Approach	40.0%	46.7%	13.3%	0%	-	-	79.2%	4.2%	16.7%	0%	-	-	3.0%	81.8%	15.3%	0%	-	-	5.3%	92.2%	2.4% (	)%	-	-	-
% Total	1.3%	1.5%	0.4%	0%	3.2%	-	8.1%	0.4%	1.7%	0%	10.2%	-	1.3%	35.2%	6.6%	0% 4	43.0%	-	2.3%	40.3%	1.1% (	)% 4	13.6%	-	-
PHF	0.750	0.500	0.250	-	0.833	-	0.792	0.250	0.667	-	0.783	-	0.500	0.902	0.725	-	0.882	-	0.688	0.758	0.417	-	0.773	-	0.856
Motorcycles	0	0	0	0	0	-	0	0	0	0	0	-	0	2	0	0	2	-	0	2	0	0	2	-	4
% Motorcycles	0%	0%	0%	0%	0%	-	0%	0%	0%	0%	0%	-	0%	1.2%	0% (	0%	1.0%	-	0%	1.1%	0% (	)%	1.0%	-	0.8%
Lights	6	2	1	0	9	-	37	1	8	0	46	-	5	161	27	0	193	-	11	183	5	0	199	-	447
% Lights	100%	28.6%	50.0%	0% (	60.0%	-	97.4%	50.0%	100%	0% 9	95.8%	-	83.3%	97.0%	87.1%	0% 9	95.1%	-	100%	96.3%	100% (	)% 9	96.6%	-	94.7%
Single-Unit Trucks	0	0	0	0	0	-	1	0	0	0	1	-	0	1	2	0	3	-	0	2	0	0	2	-	6
% Single-Unit Trucks	0%	0%	0%	0%	0%	-	2.6%	0%	0%	0%	2.1%	-	0%	0.6%	6.5%	0%	1.5%	-	0%	1.1%	0% (	)%	1.0%	-	1.3%
Articulated Trucks	0	0	0	0	0	-	0	0	0	0	0	-	0	0	0	0	0	-	0	0	0	0	0	-	0
% Articulated Trucks	0%	0%	0%	0%	0%	-	0%	0%	0%	0%	0%	-	0%	0%	0% (	0%	0%	-	0%	0%	0% (	)%	0%	-	0%
Buses	0	0	1	0	1	-	0	0	0	0	0	-	1	2	0	0	3	-	0	1	0	0	1	-	5
% Buses	0%	0%	50.0%	0%	6.7%	-	0%	0%	0%	0%	0%	-	16.7%	1.2%	0% (	0%	1.5%	-	0%	0.5%	0% (	)%	0.5%	-	1.1%
Bicycles on Road	0	5	0	0	5	-	0	1	0	0	1	-	0	0	2	0	2	-	0	2	0	0	2	-	10
% Bicycles on Road	0%	71.4%	0%	0% 3	33.3%	-	0%	50.0%	0%	0%	2.1%	-	0%	0%	6.5%	0%	1.0%	-	0%	1.1%	0% (	)%	1.0%	-	2.1%
Pedestrians	-	-	-	-	-	16	-	-	-	-	-	2	-	-	-	-	-	0	-	-	-	-	-	9	
% Pedestrians	-	-	-	-	-	100%	-	-	-	-	- (	66.7%	-	-	-	-	-	-	-	-	-	-	- 9	0.0%	-
Bicycles on Crosswalk	-	-	-	-	-	0	-	-	-	-	-	1	-	-	-	-	-	0	-	-	-	-	-	1	
% Bicycles on Crosswalk	-	-	-	-	-	0%	-	-	-	-	- (	33.3%	-	-	-	-	-	-	-	-	-	-	- 1	0.0%	-

<sup>\*</sup>Pedestrians and Bicycles on Crosswalk. L: Left, R: Right, T: Thru, U: U-Turn

Thu Oct 19, 2023

PM Peak (2:30 PM - 3:30 PM) - Overall Peak Hour All Classes (Motorcycles, Lights, Single-Unit Trucks, Articulated Trucks, Buses, Pedestrians, Bicycles on Road, Bicycles on Crosswalk) All Movements

ID: 1123727, Location: 48.494416, -123.38407, Site

11

6 7 2

Ω

Code: TIN000987

[W] Royal Oak Ave

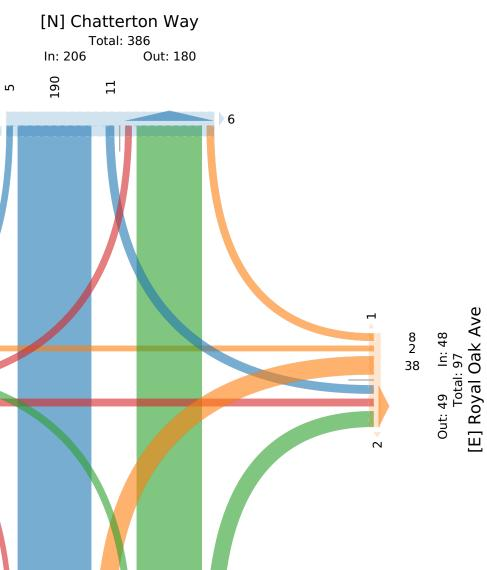
Total: 28 15 Out: 13

In: 15



# McElhanney

Provided by: McElhanney Kamloops 710 Laval Crescent, Kamloops, BC, V2C5P3, CA



Out: 230 In: 203

Total: 433 [S] Chatterton Way

166